





Presentation

Overview

Part 1: Plan Overview

Part 2: County Hazards

Part 3: How to Prepare

Part 4: Get Involved



Local Hazard Mitigation Plan



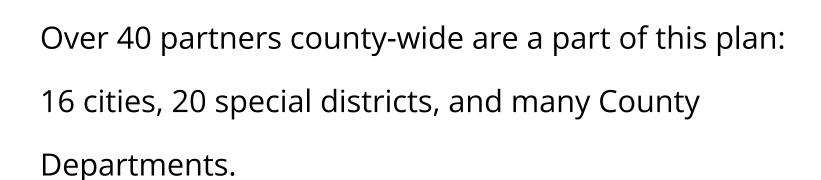
The planning process includes:

working with cities, special districts, and county departments to identify priority hazards in their jurisdictions.

The Local Hazard Mitigation Plan (LHMP) is a 5-year



identifying mitigation strategies for each hazards identified.



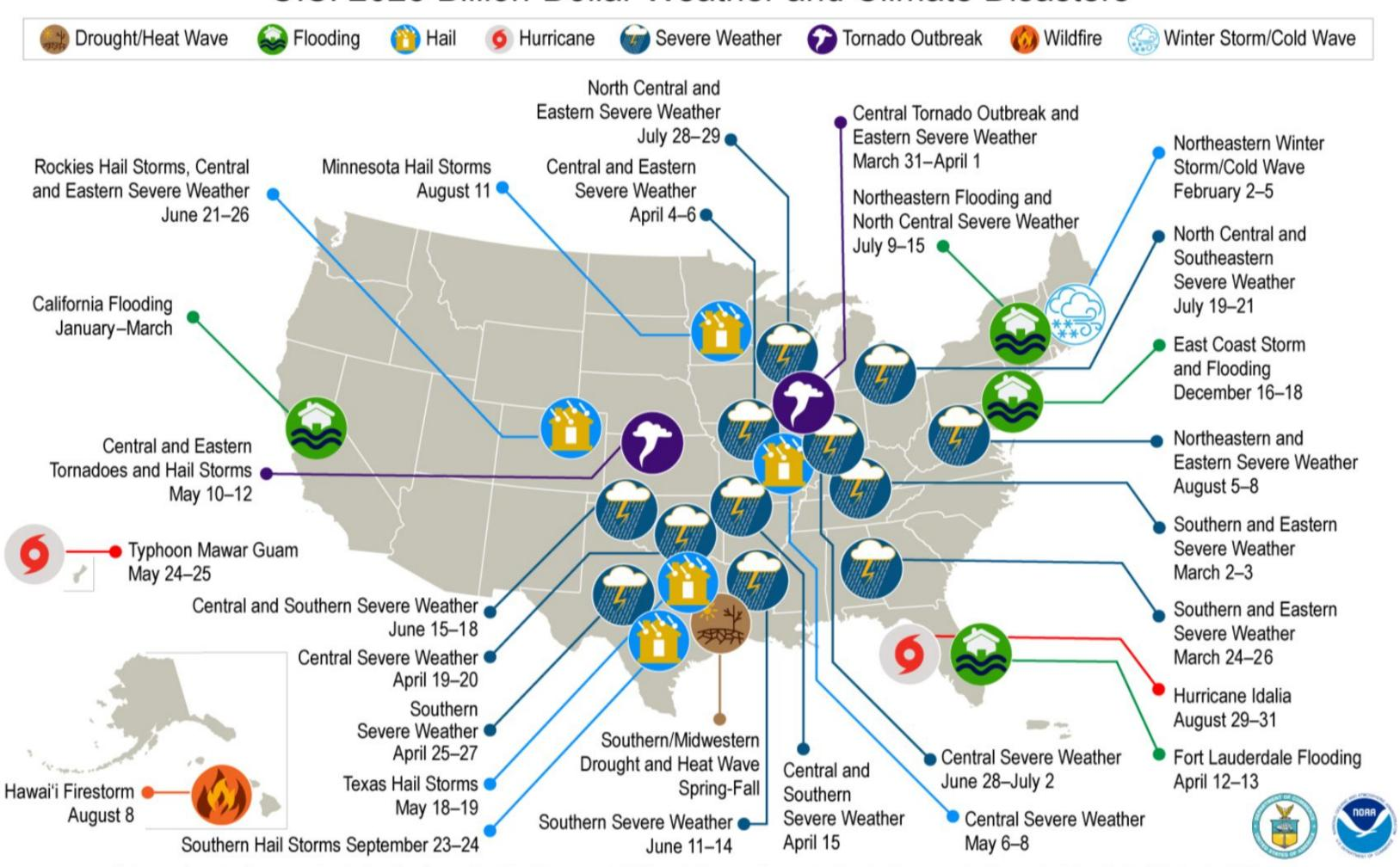
plan that sets the mitigation priorities for the County.



asking the public for feedback on the plan.

Now that we have a draft, we want to hear your comments!

U.S. 2023 Billion-Dollar Weather and Climate Disasters





County-Wide Hazards

































Natural Hazards (Required)

- Climate Change
- Dam and Levee Failure
- Drought
- Earthquake
- Flood

- Landslide
- Sea Level Rise (new)
- Severe Weather
- Tsunami
- Wildfire

Human-Caused / Technological Hazards

- Cybersecurity Threats
- Hazardous Materials Incidents
- Utility Interruptions
- Active Shooter Incidents
- Terrorism



High Priority Local Hazards

Natural Hazards

- Climate Change
- Drought
- Earthquake

- Landslides
- Severe Weather
- Wildfire

Human-Caused / Technological Hazards

Utility Interruptions

How to Prepare for Disasters

Preparing before a disaster can help you and your loved ones recover more quickly from a disaster.



Learn your hazards

Visit

myhazards.caloes.ca.gov



Make a kit

Each pet and member of your household should have a kit.



Practice
your plan
Practice your plan and
check your emergency kit
at least twice a year.



Get Involved in the Planning Process



Read the plan!



Comment!






Share what you learned!

Check the County Website for more information.









Thank you!

For questions or comments contact:

oes-staff@so.cccounty.us (OES staff)

dciappara@ci.el-cerrito.ca.us (David Ciappara)

jvalenzuela@kensingtonfire.org (Johnny

Valenzuela)